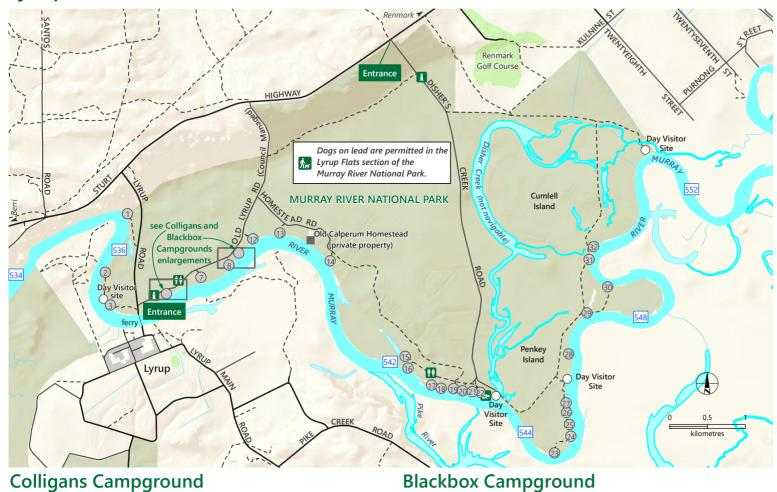
## **Murray River National Park**

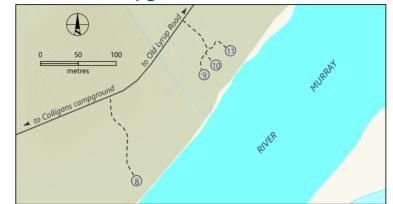
## **Lyrup Flats**





**Blackbox Campground** 





Sealed road Unsealed road Track Murray River kilometre marker (distance from Murray mouth) Murray River National Park Built-up area Campsite number Day Visitor Site Waterbody Park information Boat access Campground



DEW does not guarantee that this map is error free. Use of the map is at the user's sole risk and the information contained on the map may be subject to change without notice. Cartography by DEW, Mapland - 2025

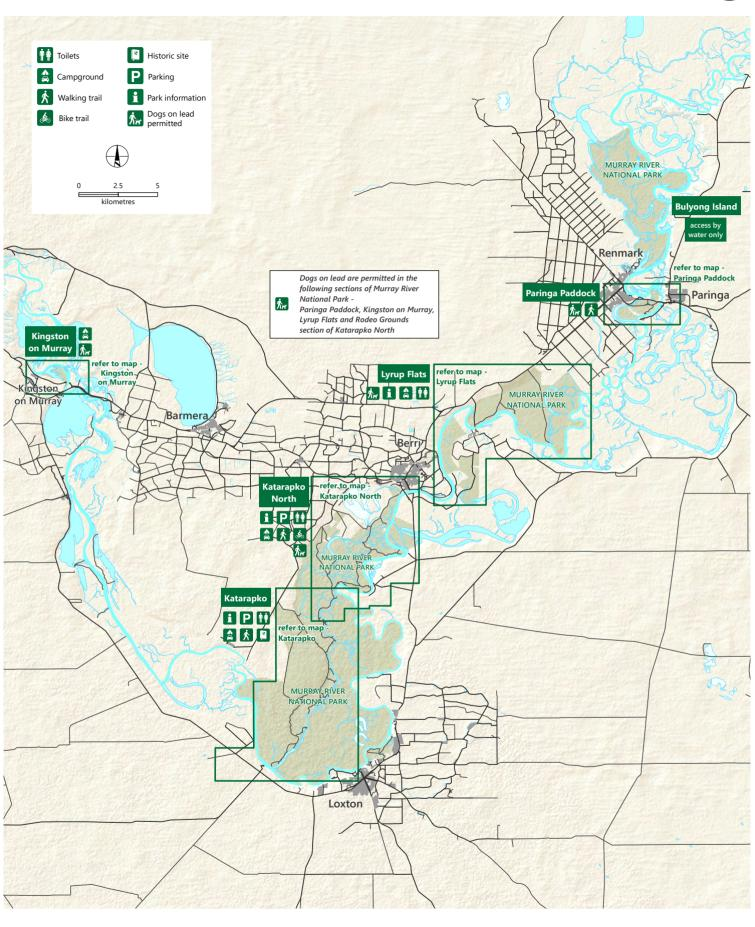
Book online at parks.sa.gov.au

Get the Avenza Maps app

to use park maps on your phone. For more information, contact: Department for Environment and Water E: parks@sa.gov.au P: 08 8207 7700

## **Murray River National Park**









DEW does not guarantee that this map is error free. Use of the map is at the user's sole risk and the information contained on the map may be subject to change without notice.

Cartography by DEW, Mapland - 2025

Book online at parks.sa.gov.au

Get the Avenza Maps app
to use park maps on your phone.
For more information, contact:
Department for Environment and Water
E: parks@sa.gov.au
P: 08 8207 7700