

Western Kangaroo Island Marine Park

Draft Management Plan Amendment 2020





Management Plan Amendments

The Western Kangaroo Island Marine Park Marine Park Management Plan was adopted in 2012. It provides the statutory basis for the management of Western Kangaroo Island Marine Park. It is a strategic document that defines the boundaries of the various zones and sets out strategies to address management challenges.

The Minister for Environment and Water may amend a marine park management plan at any time. As required under the *Marine Parks Act 2007*, a draft amendment must first be prepared and released for public consultation.

The Western Kangaroo Island Marine Park Management Plan Draft Amendment is now released for public consultation. Members of the public are invited to make a submission.

After all submissions have been received and considered, a final marine park management plan amendment will be prepared and forwarded to the Minister for Environment and Water for consideration, together with a detailed analysis of submissions received.

This draft amendment proposes the following alterations to the Western Kangaroo Island Marine Park Management Plan.

Amendment 1 – Habitat Protection Zone (HPZ-1)

This amendment will extend HPZ-1. It is proposed in response to proposed alterations to SZ-3 (see Amendment 2).

Current plan content Page 13 (6.1.1. Habitat Protection Zones)	Replace with the following:
(a) the area defined in map 04 and referred to as HPZ-1;	(a) the area defined in map 04(A) and referred to as HPZ-1 (see map 04(A) attached);

Amendment 2 – Sanctuary Zone (SZ-3)

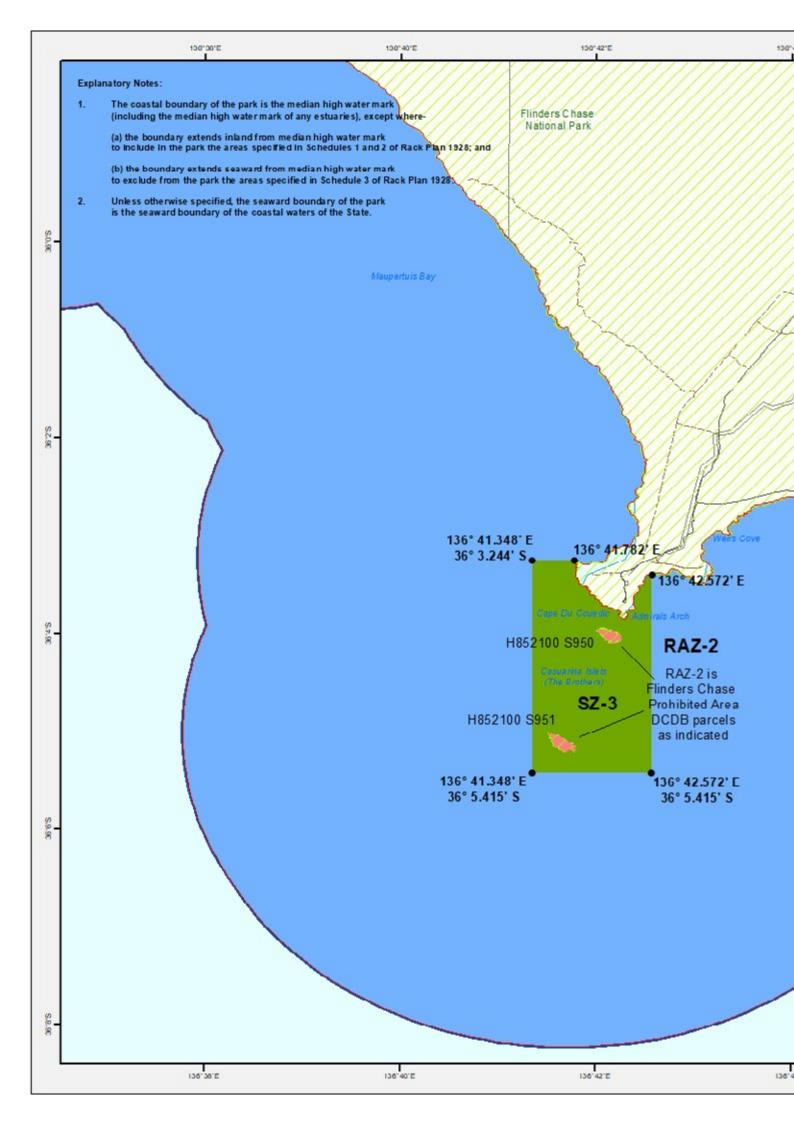
This amendment is proposed to alter the boundaries of SZ-3.

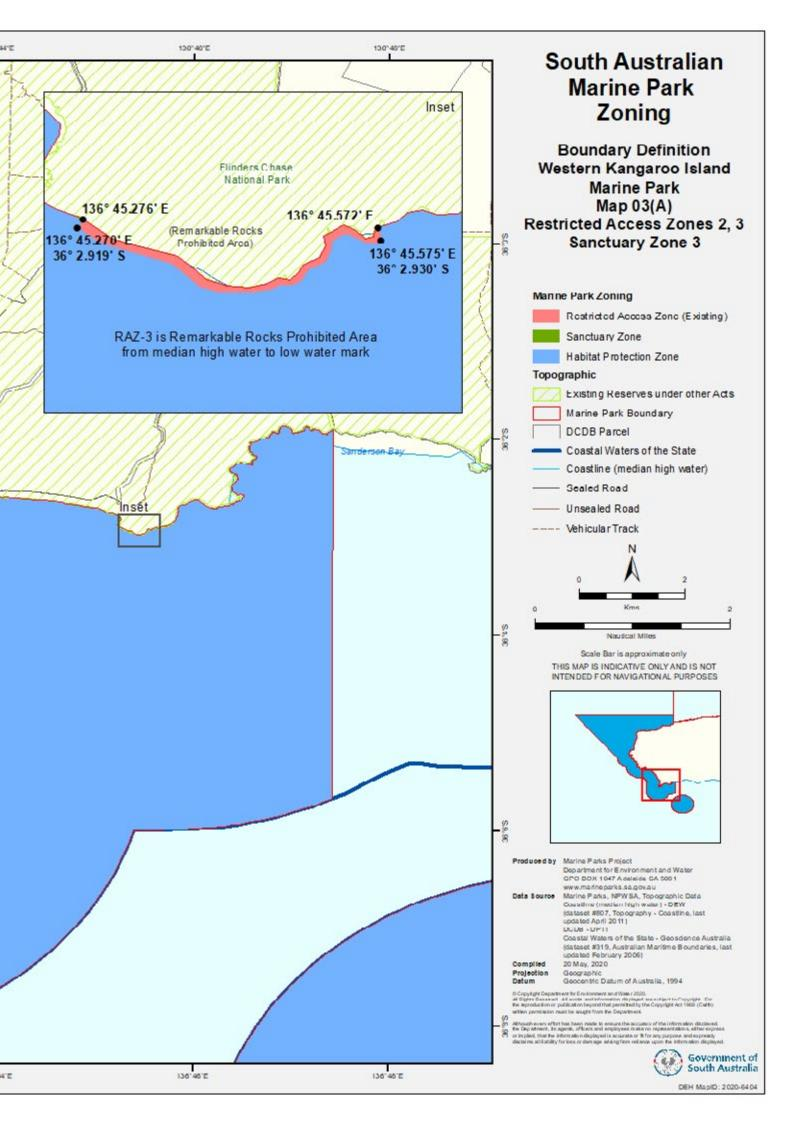
Current plan content	Replace with the following:
Page 14 (6.1.2. Sanctuary Zones)	
(c) The area defined in map 03 and referred to as SZ-3;	(c) The area defined in map 03(A) and referred to as SZ-3 (see map 03(A) attached);

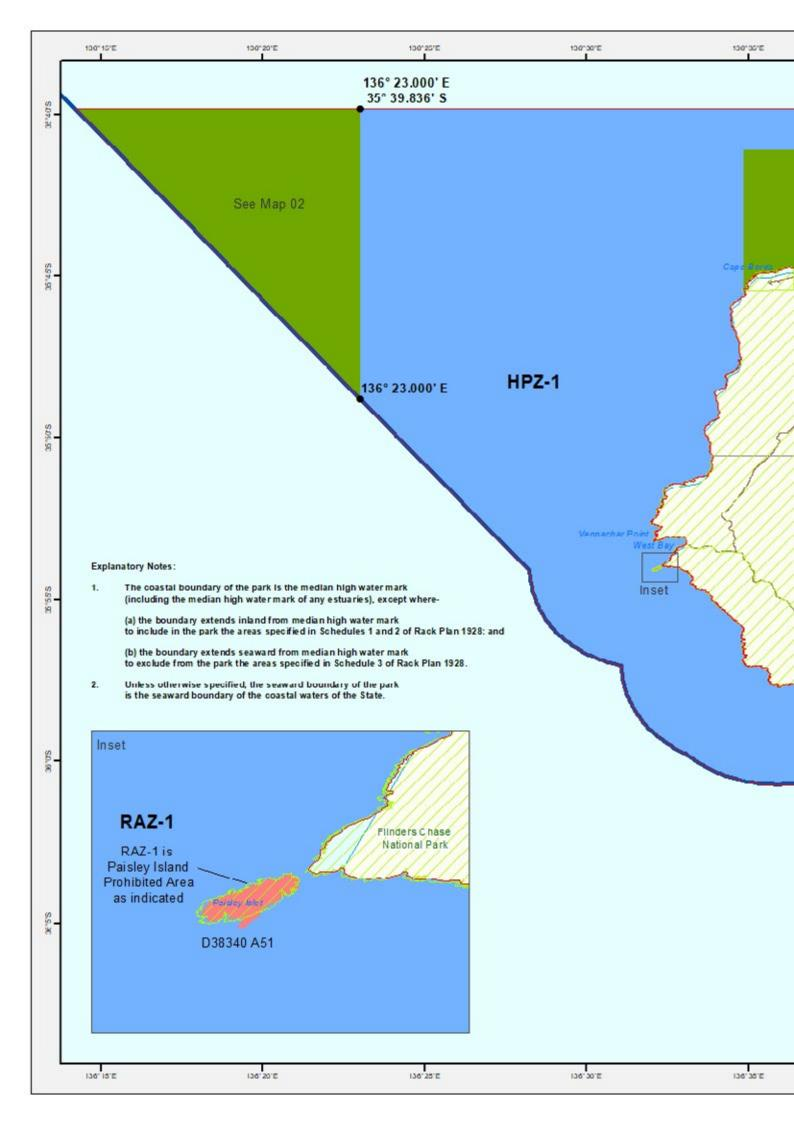
Amendment 3 – Boundary Definition Maps

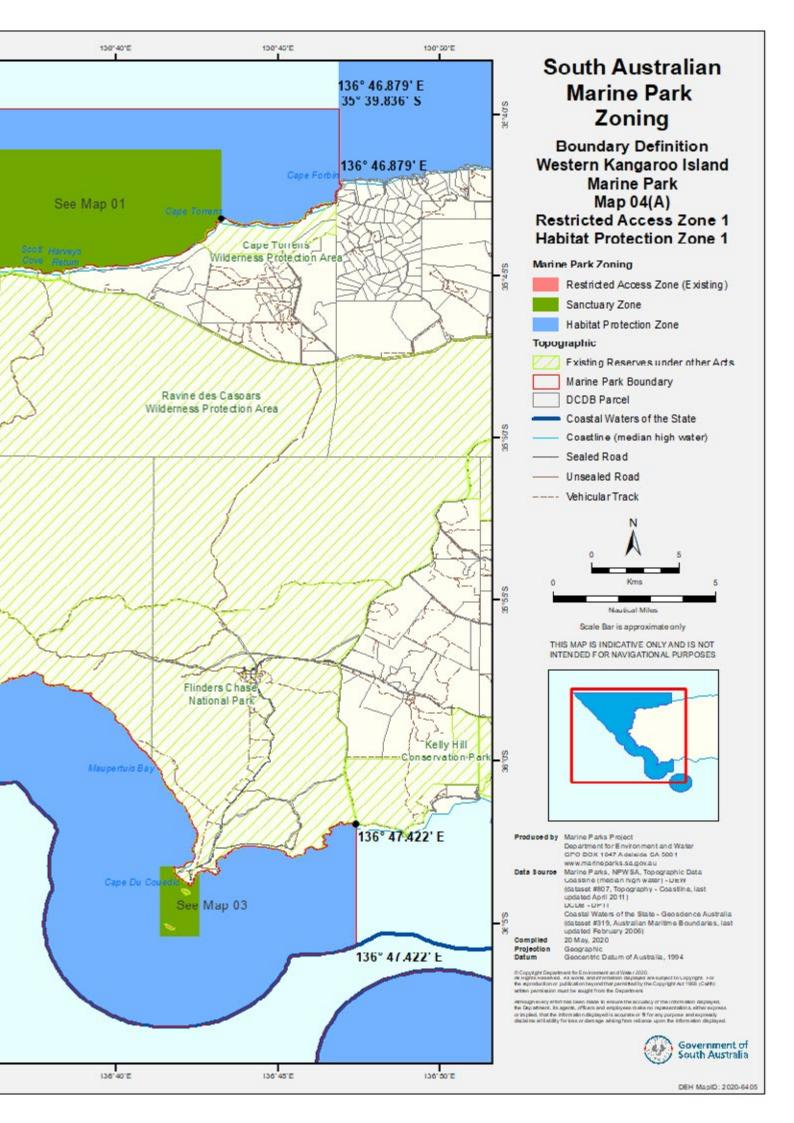
This amendment is proposed to confirm the maps that will define the altered zone boundaries.

Current plan content	Replace with the following:
Page 14 (6.2. Boundary Definition Maps)	
The zones identified above are defined in	Map 03 and map 04 are deleted.
Boundary Definition Western Kangaroo Island Marine Park Maps 00-05 (refer Appendix 1).	The zones are now defined in map 03(A) and map
	04(A) (see attached, as well as map 01, map 02
	and map 05 as defined in the Western Kangaroo
	Island Marine Park Management Plan 2012.









Invitation to contribute

This draft marine park management plan amendment is now released for public consultation. Members of the public are invited to make a submission on the draft amendment.

Guidelines for making a submission.

To ensure that your submission is effective:

- make sure that your submission is clear and concise.
- If your submission relates to a specific park or zone, please ensure that you describe the name and number of the relevant draft amendments (e.g. Western Kangaroo Island Marine Park Draft Management Plan Amendment, Amendment number 2).
- If you disagree with the proposed amendment, explain why you disagree and outline what you would like to see as an alternative.
- If you agree with the proposed amendment, explain why you agree.

Please note that your submission will become part of the public record and will be available to anyone who requests a copy unless you specifically request otherwise.

Submissions close at 5pm on 10 July 2020

Written submissions:

SA Marine Parks Review
Department for Environment and Water
GPO Box 1047
Adelaide SA 5001

E-mail submissions:

marineparks@sa.gov.au

Online submissions:

Yoursay sa goy au/decisions



With the exception of the Piping Shrike emblem, other material or devices protected by Aboriginal rights or a trademark, and subject to review by the Government of South Australia at all times, the content of this document is licensed under the Creative Commons Attribution 4.0 Licence. All other rights are reserved.





