Annual highlights 2020-2021





Advice provided

landholders



1**750**kg

Pindone-treated carrots distributed

333 feral deer

532 goats

806 kangaroos





Improved capacity of primary producers through:

60 soil tests, **67** participants at field days

43 soil workshop participants

19 participants in Bushfire Recovery and Land Management Course

13 Biodiversity Action Plans with vignerons

74 collaborations with agriculture and industry groups





Advice provided to >300 landholders

for Water Affecting Activities (WAA)

20 stakeholders/ groups engaged in McLaren Vale Water Security Planning



21 compliance investigations conducted for WAA



26 WAA

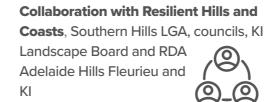


WAA permit forms improved, Assessment Database developed, and water monitoring conducted





57 participants in Climate Smart Farming Forum







>175,000 tubestock planted + 27kg seed directly sown at Deep Creek, Newland Head and Stipiturus conservation parks for threatened birds

64 volunteers supporting hooded plovers' nest protection and awareness-raising







270 cattle guards installed to trial protection of paddock trees + 2938 paddock trees planted to provide habitat for declining woodland birds



Community



269 Bushfire Recovery Grants to landholders affected by the Cudlee Creek fire + 28 Grassroots Grants to individuals and groups

>500 community members and stakeholders engaged in landscape planning





>11,000 Facebook followers + 10% increase in

followers in 12 months



Planning and working together with **First Nations**



71 volunteer supported and

Hills and Fleurieu Landscape Board

In its first year of operation the board has worked hard to ensure the region's landscapes and natural resources are managed sustainably.

The board sees itself as a regional facilitator, catalyst and partnership builder. This role involves supporting and aligning the landscape management work being done, fostering local capacity, championing innovation and helping share knowledge between stakeholders.

The board has seven members who are local community representatives, and are assisted by 40 hard-working staff.

Board Members: Andy Lowe, Drew Smith, Chris West, Amy Williams, David Greenhough (Chair), Carol Schofield, Janet Klein.




A new vision and plan

This year, the board was responsible for the important task of preparing a 5-year Landscape Plan to guide the stewardship and restoration of the region's landscapes. The region faces significant challenges that are set out in the plan.

The board worked hard to integrate the passion, aspirations and ideas of our community into the plan, and to set a bold vision for the region.

We hope the plan will help align everyone's efforts and build stronger partnerships to achieve the plan's priorities.

A heartfelt thanks to the over 500 people who contributed their ideas during the planning process. We look forward to implementing the plan with you over the next five years.



Key funding partnerships

Regional Land Partnerships - Australian Government

The board is proud to partner with the Australian Government to deliver outcomes for the National Landcare Regional Land Partnerships (RLP) program. This year, the board delivered Core Services, such as communications, regional planning, First Nations partnering and the Regional Agricultural Landcare Facilitator, and four projects: Healthy Soils Healthy Landscapes, Back from the Brink, Threatened Orchids Recovery, and Bushfire Recovery for Threatened Species.

Bushfire Recovery - State and Australian Government

The board and Department of Primary Industries and \$0.47m Regions partnered to deliver the Building Back Better Agriculture and Land Management – Cudlee Creek Bushfire project. Co-funded by the South Australian and Australian Governments through the Disaster Recovery Funding Arrangements, this project is working to support:

- Cudlee Creek land managers in fire recovery through soil, watercourse, and pest plant and animal management activities
- Economic recovery through engagement of local contractors
- Land managers building and maintaining disaster resilience

The Woodland Birds Resilience project builds on a long-\$0.75m term partnership with Trees for Life, delivering the Paddock Tree Project in the eastern Mt Lofty Ranges. With support from the Australian and South Australian governments, the project has worked this year with producers to improve the resilience of woodland bird populations by planting and protecting scattered native trees on grazing properties in the Cudlee Creek fire scar. Working closely with DEW, a fire planning tool is also being developed to help prioritise locations for prescribed burning to improve habitat quality for key threatened bird species.









Your levies at work

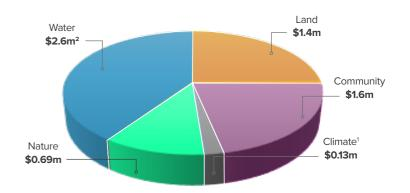
Under the Landscape South Australia Act 2019, the board raises a landscape levy and a water levy to deliver its obligations and support landholders, industry, and the community to manage our region's landscapes.

The board's **Annual Business Plan** sets out the programs that are invested in by the board. The levies also enable the board to attract additional funding and support to increase the amount of work achieved in our region.

In 2020-2021, key programs for levy spend included:

- supporting landholders to adopt sustainable land management practices (soils, pests, water, biodiversity)
- collaborating to manage emerging weeds, pests and impact-causing native species
- water allocation planning and implementation to support sustainable use of water resources
- involving First Nations, community groups, volunteers and landholders in restoration of landscapes.

2020-2021 Levy investment in 5 priorities



¹The Business Plan 2020-21 included a targeted project supporting climate resilient agriculture; other climate-adaptation work, including water security planning and regenerative agriculture, are embedded in the budgets of other priorities.

²This includes \$1,404,000 as a contribution towards State water planning and management costs, including water licensing, water monitoring, compliance activities and policy advice to support the management of water resources.

Connect with us



Ph: 08 8391 7500



Upper level, corner Mann & Walker streets, Mount Barker, SA, 5251 5 Aldinga Road, Willunga, SA, 5172



landscape.sa.gov.au/hf



facebook.com/HFLandscapeSA



youtube.com (search 'Hills and Fleurieu Landscape Board')



hf.landscapeboard@sa.gov.au

